


Moderator: Paul Conrads



1:40 PM

2:00 PM

2:20 PM

2:40 PM

Report Cards and Multi-scale Assessments using Louisiana's Coastwide Reference Monitoring System

Mary Khoury

The Great Lake Information Management and Delivery
System: Fostering Shared Goals and Collaborative Solutions

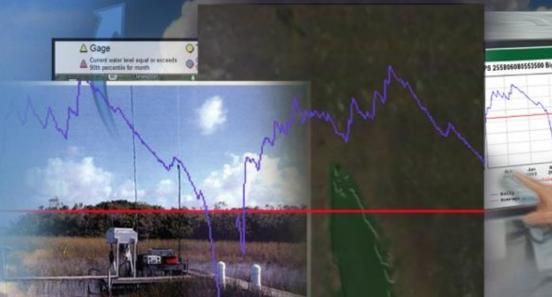
Daniel Sullivan

Tributary and Nearshore Monitoring for Real-Time Evaluation of Great Lakes Restoration

Heather Henkel

Real-Time Evaluation of the Water-Control Plan and its Impacts on Tree Islands in the Florida Everglades

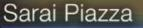
NCER2013





Leveraging Real-time Monitoring Network

Moderator: Paul Conrads



Report Cards and Multi-scale Assessments using Louisiana's Coastwide Reference Monitoring System

NCER2013

Session

:40 PM

24

Moderator: Paul Conrads

Mary Khoury

Knowledge

The Great Lake Information Management and Delivery System: Fostering Shared Goals and Collaborative Solutions

Dynamic

Maps

Decision

Tools

Great Lakes Information Managemen & Delivery System

problems facing the Great 1

Data

Catalog

assword 60

Type a keyword to Search

Adapt

Assess &



9

Session

2:00 PM

24



Part 1 Session 24

Moderator: Paul Conrads

Daniel Sullivan

2:20 PM

3

Tributary and Nearshore Monitoring for Real-Time Evaluation of Great Lakes Restoration

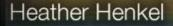
Johan + 10%



Part 1 Session 24

2:40 PM

Moderator: Paul Conrads



Real-Time Evaluation of the Water-Control Plan and its Impacts on Tree Islands in the Florida Everglades

10 this Cypress National Preserve BCA

